Talent TSP Update

Open House Meeting #2

January 20, 2015 4:00 PM – 7:00 PM Talent Community Hall; 208 E Main St, Talent, OR

OPEN HOUSE PURPOSE

The purpose of the open house was to solicit public feedback on a range of transportation system improvement alternatives for the TSP. This open house was set up as a joint meeting with the I-5 Exit 21 Interchange Area Management Plan (IAMP) since the projects are both at a similar point the plan development process.

OPEN HOUSE NOTIFICATION

The open house was advertised in the following ways:

- 1. ODOT Press Release on January 16, 2015
- 2. Mail Tribune Article on January 16, 2015
- 3. Mail Tribune Announcement on January 19, 2015
- 4. Other Need information from Zac and Don

Additionally, meeting date and time was listed on the City and ODOT websites.

OPEN HOUSE FORMAT

The open house included 24 display boards for the TSP (see attached) as well as 4 display boards for the IAMP. The boards were set up on easels around the room to allow people to circulate and ask questions.

Meeting attenders were greeted at the door and encouraged to sign in on one of the attendance sheets on the entry table. The sign-in sheets include 30 entries. The meeting was attended by more than 30 people as some entries did include more than one person and some people chose not to sign in.

The entry table also included the following display placard along with strips of colored dots that were available to provide another method of providing feedback on the information presented in the displays. Many people took advantage of this opportunity and the attached presentation materials include the placement of these stickers to indicate support.

Do you have some favorite concepts?

Take as trip of dots and place one next to each of your favorite ideas. Please limit dots to one per concept. Lastly, the entry table included comment cards and pens. These were also distributed at other tables in the Community Hall. The comment cards did not include specific questions but provide an opportunity to submit written feedback on the information presented at the open house for either project.

COMMENTS COLLECTED

Nine comment cards were collected. Comments are listed below.

Card 1:

- I would like to see walking generally given highest priority, followed by nonmotorized, with motorized transport third. We are all pedestrians first and last.
- Walkers and bikers are more vulnerable, need protection from autos, etc. but also can often have their needs met in more modest, less expensive ways.
- A pedestrian rich city scape is inviting for shoppers, attractive for livability.
- In the long term, aren't we transitioning away from fossil fuels
- Those of us who are most at risk children, the disabled, the elderly are the most likely to depend primarily on walking in some form.

Card 2:

- Need left turn signal on West Valley View at 99. Drivers waiting to turn onto 99 are
 often oblivious to pedestrians. When I first moved here one almost ran me over. This
 happened again but I was watching and avoided the vehicle. Both times I had to jump
 out of the way, and both times the drivers continued to accelerate and drove on never
 knowing I was there. On another occasion, I met another pedestrian who was visibly
 upset and who told me she had also been almost hit.
- Bicycle lanes in Talent make room by using angle parking on one side of street, no parking on the other side?

Card 3:

- Improve access to Bear Creek Path from Creel Rd., this great resource is so close but so dangerous to access (need to walk several blocks south and cross 4 lanes of high speed traffic.
- Private bus transportation from Talent to Ashland late in the evening. Wonderful entertainment/restaurants. It would be nice to enjoy without working about late nigh driving.
- Perhaps totally unrelated but will the traffic noise from I-5 ever be reduced? Most of us live at least ½ mile from I-5 but the roar of traffic at times is deafening. Road resurfacing?

Card 4:

Would like to see upgrade of pedestrian and bikeways, Rapp Road from Talent Avenue to Wagner Street. Rehab bridge over Wagner Creek to accommodate pedestrians.

Card 5:

- Need easy access to Bear Creek Greenway from 99 for pedestrians and bike riders south of Creel Road. Now we have to walk on roadway quite a ways to get entry. Sidewalks will help.
- Could there be weekend nite bus schedules to Ashland to take advantage of dinner restaurants and nite events?

Card 6:

- Could the south end of Talent at Creel get direct paved access to the greenway bike path?
- Please pave the existing connection from 99 to greenway.

Card 7:

- My biggest concern is pedestrian traffic crossing Wagner Creek at Rapp Road. Anything that can be done to make this creek crossing safer would be a really good idea.
- I'd also like to see the speed limit on Rapp Rd. reduced from 40 to 35 (or less). I think the 40 mph limit just encourages some drivers to do unsafe things.

Card 8:

- The options for T-4 and T-5 seem well aligned with future growth being accommodated without negative impact on existing routes.
- Future planning should focus on maintaining existing routes and improving. Reducing capacity, speed, # lanes on 99 seems like a drastic move in wrong direction. W Valley View should be maintained with current footprint. Seek alternative routing to provide greenway access. Bring them into town via Suncrest.
- Thanks for sharing these ideas with the public. I appreciate the work you're doing.

Card 9:

- Unhappy with the thought of money it will cost to solve non-existent problems. Why are we so enamored of bottle-necking the major artery (99) through town? Is West Valley View so very dangerous with its already-existing sidewalks and bike lanes? Focus money on building sidewalks where there are only soft shoulders,
- The road diet in Ashland has seen no pedestrian or bike traffic increase. Let's stop trying to be Ashland.

Attachments: Sign-In Sheet Comment Cards Presentation Boards

	0/5	5.			Z	- WO				
Email	9-7523 monolalledenegen C	Tadet OR 97540 nicleboug al 1 at 100		latent OR 97540 where ever	97540 RON-RO BAILE NOT MAIL. COM	mlynnbenson @hotneil.com	cgomeze ntdiorg	mayorecity of talent. 03	Cours il woos an Dean	97540 hood in boxes
ZIP	6-26-2	97540	distp	otesto	97540	×		97540	Ņ	97540
State Estado	S	SA O	Y	do	- XIO	ŕ	0 K		ØR	OP
City Ciudad	Ashlub OR	Tarlet	Talent OR 9754	labert	TALENT UN	-l	Adhend	TALENT	*	Talent
Address Dirección	E P.O Box 4	1695 Summe PI	Box 243	321 Talent Due	1364 LITHIA WAY TALENT, OR			THENT OR	231 Christophon way	211 Christophery
Name Nombre	MARSHALL COLE	Nieh Burg	John Morrison Box 243	Marian 321 Tale	Ranging RoBAK	Lynn Robalt	Edens Gumez	NAMEN STRICKER	Juan Dean	Gurry Had

b

	to	200			b						
Email	helgamot @mind. net	OR 97540 Piatáil 480 ama'il. com	OR 97540 d-hastings @ june.com	OT 7540 TEUREI 641 (2) CITLET	OR 77540 Scg.nds agmail, con	Current and company of	Joigest Qmail.com	Sdjude clatering			
ZIP	DR 97540	97540	97540	9×40	97598	C2340					
State Estado	M	SR	ÓR	20	OR	100222000000000000000000000000000000000					
City Ciudad	Talent	Talent	Talent	TALENT	Tgleat	CHANNER	1ª leut	tert	talent	Falent	
Address Dirección	124 Lani Way	John - Judy and 22 79 Suncrest Rd	100 N. Pacific Huy #73	TOM CORPIGAN PO BUT CITY PHENTER	-onrad Greeding 552 Louis JAve REPO Tgleat	EVAN PRICHER RO BOX 699	1706 Lithia W		690. S. Pacific Huy	Ggo, S Rich's Huy	
Name Nombre	Helge Motley	John - Judy Casa	DORIAN HASTINGS	TOM CORFIGM	Conrad Farchner	EUGN PRICHER	ubi Riley	Stevedul	Vernider Miles	Ryan Miles	

Open House Talent Transportation System Plan Update and I-5 Exit 21 Interchange Area Management Plan January 20, 2015 Open House Talent Transportation System Plan Update and I-5 Exit 21 Interchange Area Management Plan January 20, 2015

Name Nombre	Address Dirección	City Ciudad	State Estado	ZIP	Email	
Michnel Zwick	233 Eva Wy #47	4 alert	0 R	ofstb	michal. Zwick agaril.com	
zabethZwid	Clizabeth Zwick 233 Eval Jay#47	Talent	OR	97540	lizzwick@yahoo.com	
Edulat Roules	200' Mackbarry ct	, n	ţ¢	ij		
ARON ANDERS	SHARON ANDERSON 166 AUTUMN RIDGE OT				SCANDERSONIQUHARTER. US	ション
eía Hazel	1370 Lithia Way	Talent			Feliciahaze msn. com	
n Robert	Jin Robert 526 Wagner	talent				
Steve Parks	300 BLACKBERRY 67	יסוביין	ŏ	ohsho		
1 Hitchcode	Tam Hitchcode 129. N. FRONT	Teled				
n waten	aun watsin 1567 Summer PI	Talent	OR	onslb	dawn pally eya hoor om	
Tom Hazel	1370 Lithia Way	Talent	20	24515	hodaly 100 yahor. com	

COMMENT CARD Open House Talent Transportation System Plan Update and I-5 Exit 21 Interchange Area Management Plan January 20, 2015 Name (Optional): <u>Etizabeth Zwick</u> Company/Affiliation (if applicable): <u>Together for Talent - Trails Committee</u> Address: <u>233 Eva Way #47 Talent</u> Phone: <u>541 499-2264</u> Email: <u>lizzwick@yahoo.com</u>

COMMENTS

I would like to see walking generally given highest priority, followed by nonmotorized, with motorized Continue on reverse of this card transport third. We are all pedestrians first + last

COMMENTS (cont.)

Walkers + bikers are more vulnerable, need protection from autos, etc. but also camphave their needs met in more modest, less expensive ways. A pedestrian rich city scape is inviting for chappers, attractive for livability. In the long term, aren't we transitioning away from tossil fuels. Those of us who are most at risk - children, the disabled, the elderly-are the most likely to depend primarily on walking in some form.

COMMENT CARD

Open House Talent Transportation System Plan Update and

I-5 Exit 21 Interchange Area Management Plan

January 20, 2015

Name (Optional): Garry Hood Company/Affiliation (if applicable): Address: 211 Christopher Way Phone: 591-326-5539 Email: hoodinhox@gmail.com COMMENTS D Need left turn signal on west Valley View at 99, privers waiting to turn onto 99 are often oblitious to pedestrians, when I first moved here one & Continue on reverse of this card

COMMENTS (cont.)

almost ranme over, this happened again but I was watching and avoided the vehicle. Both times I had to jump out of the way, and hoth times the drivers continued to accellerate and drove on never Knowing I was there on another occassion I met another pedestrian who was visibly oupset and who told meshe had also been almost hit. 2 Bicycle lanes in talent - make room by using angle parting on one side of street, no parking on the other side?

COMMENT CARD	I .
Open House	
Talent Transportation System Plan Update and	
I-5 Exit 21 Interchange Area Management Plan	
January 20, 2015	
Name (Optional): RON ROBAK	
Company/Affiliation (if applicable):	
Address: 1364 LITIHIA WAV	
Phone: 541-414-7608 Email: RON_ROBAK@HOTMA/L.COM	
COMMENTS	

1. I HACOVE ACCESS TO BEAR CREEK PATH FROM CREEK RD. THIS GLEAT RESOURCE IS SO CLOSE BUT SO DANGEROUS TO ACCESS (NEED TO WALK SEVERAL BLOCKS SOUTH CROSS 4 LANGES OF HIGH SPEED TRAFFIC. 2. PROVIDE BUS TRANSPORTATION FROM TALENT Continue on reverse of this card TO ASHLAND LATE DO THEE EVENING. WONDERSUL ENTERSAIN MENT/RESTAURANTS. IT LODOLD BE NICE TO ENJOY BITTOUT WOLKYING ABOUT LATENIT DRIVING (SWG.

COMMENTS (cont.)

3. PERHAPS TOTALY UNRELATED BUT WILL THE TRAFFIC MOISE
FROM IS EVER BE REDUCED? MOST OF IS LIVE
AT LEAST 1/2 MILE FROM IS BUT THE ROAR OF
TRAFFIC AT TIMES IS DEAFENING. LOAD RESURFACING?

COMMENT CARD Open House Talent Transportation System Plan Update and I-5 Exit 21 Interchange Area Management Plan January 20, 2015 Name (Optional): Company/Affiliation (if applicable): Address x Phone: Email: **COMMENTS** redos 12 bchad ORde CIV 大 Continue on reverse of this card accom. pla

COMMENTS (cont.)

COMMENT CARD	
Open House	
Talent Transportation System Plan Update and	
I-5 Exit 21 Interchange Area Management Plan	
January 20, 2015	
Name (Optional): Lynn Kolock	
Company/Affiliation (if applicable):	
Address: 1346 Lithia Way Talent OR	
Phone: Email: mlynnbenson@hotmail.com	
COMMENTS	
ONeed acress to Bear Creek Green way from 99-for	
pedestrians and bikeriders south of Creel Road. Now we have towalk on readwardintinue on reverse of this card quite a ways to get to entry. Sidewalks will help	p, wer
COMMENTS (cont.)	
2 Could there be weekend nite bus schedules to	~_ \
Ashlandto take advantage of dinner Restaur	ZTIC
Ashland to take advartage of dinner Restaur and nite events?	
	_
	182
	_
	_

COMMENT CARD Open House Talent Transportation System Plan Update and I-5 Exit 21 Interchange Area Management Plan January 20, 2015 ide is Name (Optional): DACY Company/Affiliation (if applicable): 1635 Address: Sumo CICC Email: nickboney Gil Phone: 676-6730 con not mouil **COMMENTS** ladent art 04 access to OVIS Continue on reverse of this card Connection **COMMENTS** (cont.)

COMMENT CARD **Open House Talent Transportation System Plan Update and** I-5 Exit 21 Interchange Area Management Plan January 20, 2015 Name (Optional): S. Conrad Gardner Company/Affiliation (if applicable): Address: 552 Louis JAve Talent Phone: <u>541-778-7100</u> Email: <u>Scgwww</u> Dgmail.com COMMENTS My biggest concern is pedestrian traffic Crossing Wagner Creek D Rapp Road Continue on reverse of this card Anything that can be done to make this **COMMENTS** (cont.) Creek crossing safer would be a really good idea. I'd also like to see the speed limit On Rapp Rd reduced forom 40 to 35 (or less). I think the 40 mph limit just encourages some drivers to do unsafe

COMMENT CARD Open House Talent Transportation System Plan Update and I-5 Exit 21 Interchange Area Management Plan

B

January 20, 2015

Name (Optional):
Company/Affiliation (if applicable):
Address:
Phone: Email:
COMMENTS
THE OPTIONS FOR T-4 + T-5 ME SEEN WELL ALIGNED WITH
FUTURE GROWTH BEING ACCOMPOSTED W/ OUT NEGATIVE IMPACT ON
Continue on reverse of this card
COMMENTS (cont.)
EXISTING ROUTES.
FUTURE RAMMING SHOLD FOORS ON MAINTAINING EXISTING
RATES + IMPROVING. REDUCING LAPPLITY, SPEED, HLANES OF
99 SEEMS LIKE DROSTIC MOVE IN DRONG DIRECTION. W HOLLEY VIEN
SHOULD BE MAINTAINED W/IN CURRENT FOTPRINT, SEEK ALTERNATIVE
ROUTING TO PROVIDE GREENWAY ALESS. BRING THEM INTO TOWN VIA
SUNCREST.
THANK YOU FOR SHARING THESE IDEAS H/THE PUBLIC.
I Appreciate The Hork You're Doing.

	- F
I-5	COMMENT CARD Open House ent Transportation System Plan Update and Exit 21 Interchange Area Management Plan January 20, 2015
Name (Optional):	Talent resident
Company/Affiliat	ion (if applicable):
Address:	
Phone:	Email:
	COMMENTS
Unhappy	with the thought of the money it
will cost	to solve non-existent problems. Why Continue on reverse of this card
COMMENTS (c	ont.)
are we	so enamored of bottle-necking the
mayor ar	teny (99) through town? Is West so very dangerous with its already-
Valley Ucn	So very dangerous with its already-
existing a	salvates and like lanes. Facus
	n building sidewalks where there are
only sof	t strat shoulders.
	road diet in Ashbud has seen
	tran or like traffic increase.
Let's' sto	p trying to be Ashland.



City of Talent Transportation System Plan (TSP) Update

WELCOME



Open House #2 – January 20, 2015





What can you do at the Open House today?



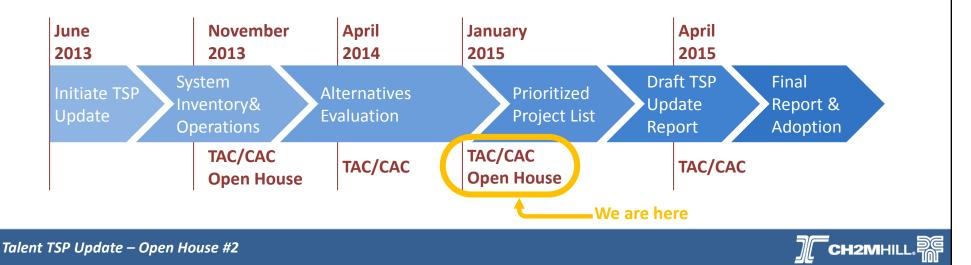
- Review the Talent TSP and IAMP 21 improvement concepts
- Learn about the next steps for the projects and how you can get involved in the process
- Talk to a staff member and ask questions
- Submit a comment form



TSP Project Purpose & Timeline

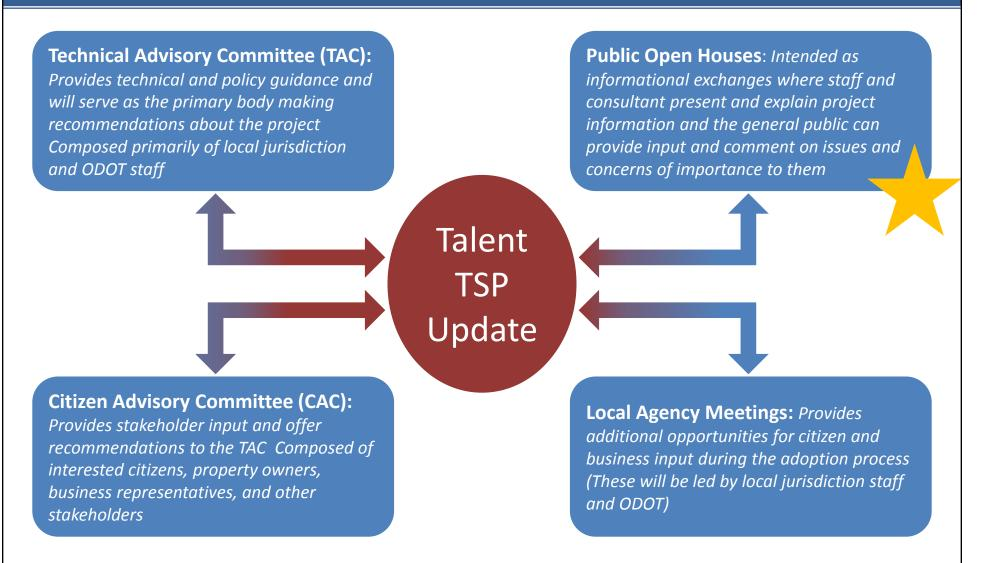


- Create a new vision for the City's future transportation needs
- Address population growth and changes in employment
- Update data sources (inventories, traffic and safety, future growth)
- Prioritize TSP projects within the city for funding
- Achieve consistency with and fulfill requirements for state and regional plans and laws



Public Involvement Process







Elements of a TSP



- Goals and Objectives for managing the transportation system
- Plans for each mode of transportation
 - Street, Bicycle, and Pedestrian Networks (standards, projects to complete network, address safety or accommodate growth)
 - Transit Network (improvements that coordinate with RVTD short and long-term plans)
 - Air, Rail, Water, Pipeline (existing facilities and any changes planned by managing agencies)

• List of planned improvements

- Prioritized (high, medium, low)
- Funded project lists
- Financing summary
 - Understanding of existing funding sources
 - List of potential new funding sources that could be pursued



Transportation System Inventory Update

Street

- Block-by-block review of facilities
- Focuses on major roadways based on functional classification
- Identifies system deficiencies (pavement and urban design)





Pedestrian

 Identifies location of sidewalks and pathways and system deficiencies

Bikeway

 Identifies location of bike lanes and pathways and system deficiencies

Public Transportation

 Identifies Bus Route and stop amenities and other public transit services



Other

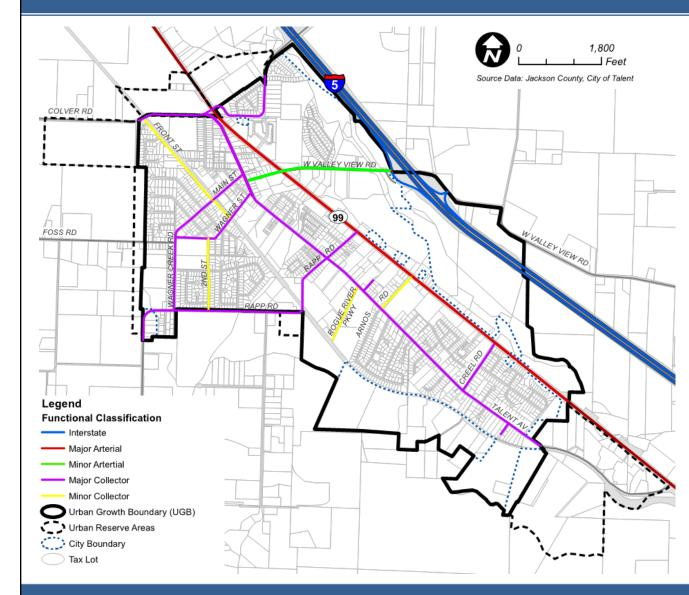
 General inventory of Rail, Air, Water, and Pipeline facilities





Street System – Functional Classification





Street inventory identifies:

- Roadways with "Poor" or "Very Poor" pavement conditions
 - Only one major collector (Belmont Road) on list
 - Everything else is local
- Urban Design Deficiencies
 - Only identified for arterial and collector streets
 - Grouped by type of deficiency:
 - No pavement
 - No curb and gutter
 - No sidewalk
 - Many streets are improved on one side but not the other

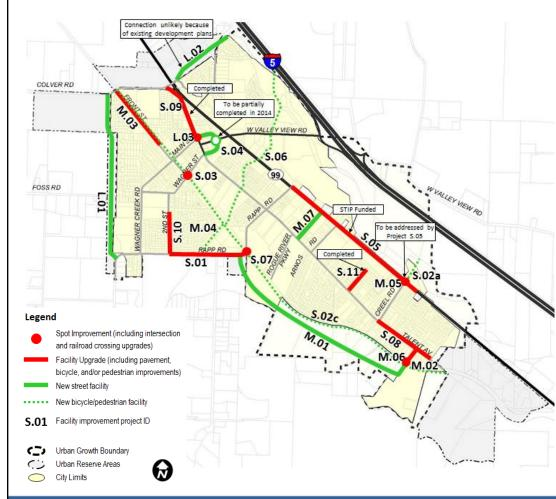
Talent TSP Update – Open House #2



Projects from 2007 TSP



The 2007 TSP includes a list of planned projects for the transportation system. Some of these projects have been or will be constructed and some are no longer feasible. The other projects will be included in the TSP Update.



Talent TSP Update – Open House #2

- S.01: Rapp Road Rebuild and upgrade to major collector standard
- S.02: Multimodal path connections:
 a: Connect to Bear Creek Greenway near Creel Rd
 b: Connect to Bear Creek Greenway near Suncrest Rd
 c: Near RR tracks from north UGB to south UGB
- **S.03:** Wagner St RR Crossing Upgrade crossing and provide for pedestrians and bicyclists
- S.04: Phased downtown circulation and redevelopment
- S.05: OR 99 Add center turn lane and medians, bike lanes, sidewalks, curb & gutter
- **S.06:** Wagner Creek Greenway Path Construct new path from Talent Ave to Bear Creek Greenway
- S.07: Rapp Rd RR Crossing Upgrade crossing and provide for pedestrians and bicyclists
- S.08: Talent Ave Upgrade to collector standard
- S.09: Talent Ave Upgrade to minor arterial standard
- S.10: Wagner Creek Rd Upgrade to major collector standard
- S.11: Nerton St complete connection
- M.01: Railroad District Construct new collector street from Belmont Rd to Rapp Rd
- M.02: Belmont Rd Upgrade to collector standard
- M.03: Front St Upgrade to minor collector standard
- M.04: Wagner Creek Greenway Path Construct new pa from Rapp Rd to Talent Ave
- M.05: OR 99 & Creel Rd Install traffic signal and turn lanes
- M.06: Belmont Rd RR Crossing: Construct new crossing
- M.07: Rogue River Pkwy Construct new connection between Talent Ave and OR 99
- L.01: Westside Construct new collector street west of city
- L.02: Suncrest Rd Redirect street along N side of Autumn Ridge subdivision between OR 99 and I-5 overpass
- L.03: Main St & Talent Ave signalization: Install traffic signals



West Valley View Road Improvement Options



- No separate lane for left turns between OR 99 and Mountain View Drive
 - Drivers turning left into streets or driveways may need to stop in the through travel lane to wait for a gap in oncoming traffic
 - Creates potential for rear-end and sideswipe collisions
- Bike lanes are narrower that desirable for this important connection between residential areas and the Bear Creek Greenway
 - 5-foot bike lanes next to vehicles driving 40 mph
 - May be okay with confident bicyclists but can be scary to many riders
 - At OR 99, bicyclists are trapped between the curb and the right-turn lane

Potential Improvements

- Two overall multimodal and safety improvement alternatives in the TSP:
 - Cross section widened to 5 lanes and combined with bicycling/pedestrian amenities
 - Cross section modified to 3 lanes and combined with bicycling/pedestrian amedia
- IAMP 21 considers concepts that are similar ideas but different ways of building the projects
- Final recommendation can include elements from different concepts shown today so please comment on your preferences



West Valley View Road – 5-Lane Combined Concept

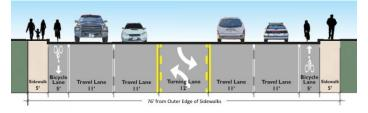




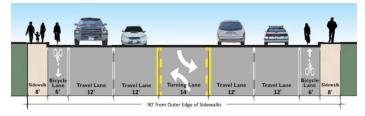
Corridor Improvements – Add Center Lane

- Improve safety by separating left-turning movements from through traffic
- Accommodate future development
- Consistent with cross section to the east
- Widen on south side where existing development is limited
- Estimated cost \$500,000-\$600,000 excluding ROW acquisition for match to existing section (*Note: does not include costs for intersection or path improvements*)

MATCH TO EXISTING 5-LANE SECTION TO EAST



MEET STANDARD FOR MAJOR ARTERIAL





OR 99 Intersection

- Option A Bicycle Signal
- Bicycle signal would be tied to the existing signal, similar to a pedestrial se
- Once activated, the westbound right-turn traffic would be stopped to allow the cyclists to safely continue through the intersection
- Option B Bike Box
- Bike box at front of the right-turn lane
- Westbound right-turn-on-red movements would be prohibited
- Only addresses conflict when traffic is stopped at red light; conflict still present after light turns green



Multi-Use Path

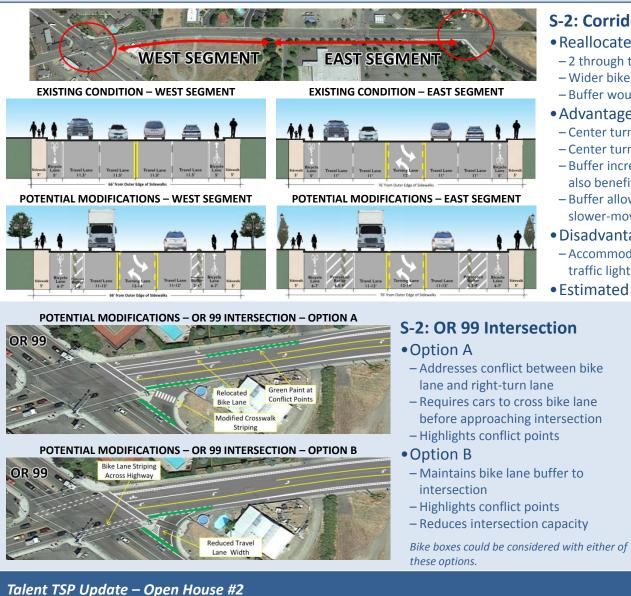
- •12-15 foot wide multi-use path located along south side
- Long-term option either as a standalone facility or extension of the south sidewalk
- West end of the Bear Creek Bridge across OR 99 to new roundabout
- •Three crossing options considered at OR 99:
 - **Overcrossing:** Spiral ramps connecting to a structure that crosses over the highway with sufficient clearance for all traffic on OR 99
 - Undercrossing: Preferred grade-separated option because it would require less of grade change than the overcrossing
 - At-grade crossing: Two-way crossing along the south crosswalk with bicycle signals that would temporally segregate path users from conflicting movements



Talent TSP Update – Open House #2

West Valley View Road – 3-Lane Combine 🛑 ept





S-2: Corridor Improvements

- Reallocate existing curb-to-curb paved surface
- -2 through travel lanes with center turning lane
- Wider bike lanes with buffer between lanes
- Buffer would be striped but could include physical barriers too

Advantages

- Center turn lane improves safety
- Center turn lane increases access to businesses
- Buffer increases distance between cars/trucks and bicyclists and also benefits pedestrians
- Buffer allows bicyclists to safely avoid road debris or pass other slower-moving riders
- Disadvantages
- Accommodates future demand but would have longer queues at traffic light at Hinkley Rd/Brammo driveway
- Estimated Cost \$200,000 \$500,000

POTENTIAL MODIFICATIONS FOR GREENWAY ACCESS



S-2: Bear Creek Greenway Access

- Option A
- Adds ramp connection but requires additional right of way
- Option B
 - Widens sidewalk but affects driveway access

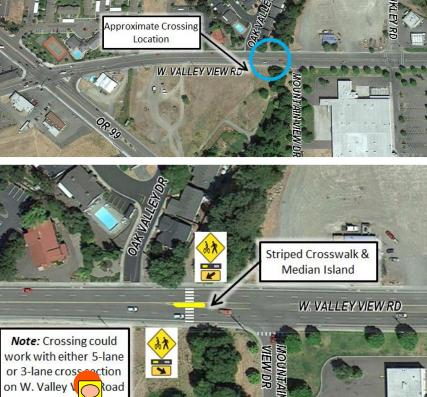


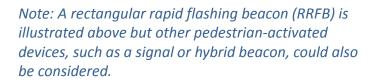
Wagner Creek Trail Crossing at West Valley View Road



The planned Wagner Creek Trail is a 1.5-mile multimodal connection between Talent residential areas on the west side of OR 99 and the Bear Creek Greenway. The alignment follows Wagner Creek which crosses West Valley View Road approximately 1,000 feet east of the traffic signal at OR 99 and 500 feet west of the traffic signal at Hinkley Road. This crossing location is between Oak Valley Drive, which intersects West Valley View Road from the north, and Mountain View Drive, which intersects West Valley View Road from the south.

This improvement concept considers a future midblock crossing with pedestrian and bicycle-activated devices at the point where the trail would cross West Valley View Road. It would install a crossing device, such as a Rectangular Rapid Flashing Beacon (RRFB), in addition to the crosswalk striping and a potential center median. This device is activated by trail users via a pushbutton convenient for both pedestrians and bicycle riders.







Rectangular Rapid Flashing Beacon

or 3-i on W.

Pedestrian-Activiated Crossing in Ashland (Flashing Beacon)

Talent TSP Update – Open House #2



Improve Rapp Road Railroad Crossing











S-3: Option A

• Reduce cr w & rsi improve signt ustance

 Adds new indust reet to

- serve adjacent lands
- Reduces traffic for residences on E Rapp Rd
- Difficult to extend to OR 99 which limits benefit as through street
- Closes E Rapp Rd to through traffic
- •Estimated cost \$1.5-\$2.0 million

S-3: Option B

- Reduces crossing skew & improve sight distance
- Adds new industrial street to serve adjacent lands
- Must allow continuous flow across railroad tracks
- Keeps E Rapp Rd open to through traffic
- Could be phased • Estimated cost \$2.0-\$2.5 million





S-3: Option C

New/Improved Roadway Roadway to be Vacated

- Reduces crossing skew & improve sight distance
- Closest configuration to what is shown in Railroad **District Master Plan**
- Could include a roundabout but must allow continuous flow across railroad tracks
- Could be oriented to allow the through movement on Rapp Rd
- •Estimated cost \$1.5-\$2.0 million

S-3: Option D

- •Improves sight distance but doesn't mange crossing skew
- Closest configuration to what is shown in Railroad **District Master Plan**
- Could include a roundabout but must allow continuous flow across railroad tracks
- •Estimated cost \$1.0-\$1.5 million



Talent TSP Update – Open House #2



Conceptual Street Network for Urban Reserve Area T-4







S-4: Option A

- Creates one east-west street connection to OR 99
- -500 feet from traffic signal
- -Would need to modify median or restrict left turns
- -Reduced speed on OR 99 desirable with development (40 or 45 mph)

• Creates three connections to Colver Rd

- -400-foot intervals
- Could consider adding center lane on Colver Rd

Note: No costs estimates have been prepared for either of these options. All of the improvements are assumed to occur with development.

S-4: Option B

• Creates one north-south street connection to OR 99

- -Connector shown 900 feet from traffic signal
 - Could widen OR 99 to add a center left-turn lane but this would create a conflict with left turns into fire station
- -Could connect opposite fire station
 - Would affect existing property use
 - Would allow for center left-turn lane but could require shortening left-turn lane at traffic signal
- -Reduced speed on OR 99 desirable with development (40 or 45 mph)
- Creates east-west street crossing the URA
- Creates two connections to Colver Rd
- -400-foot intervals
- -Could consider adding center lane on Colver Rd





Conceptual Street Network for Urban Reserve Area T-5





S-5: Option A

- Creates access to western part of URA with connection to OR 99
- -500 feet from traffic signal
- -Could widen OR 99 to add center left-turn lane without conflicts
- -Reduced speed on OR 99 desirable with development (40 or 45 mph)
- -Could align opposite Option A for TA-4 to create a single intersection
- Could be modified to align opposite Option B for TA-4 to create a single intersection
- •Creates access to eastern part of URA with connection to Suncrest Rd
- Alignment shown is opposite a Willow Springs Dr which is a variation on a proposed connection in the 2007 TSP

Note: No costs estimates have been prepared for either of these options. All of the improvements are assumed to occur with development.



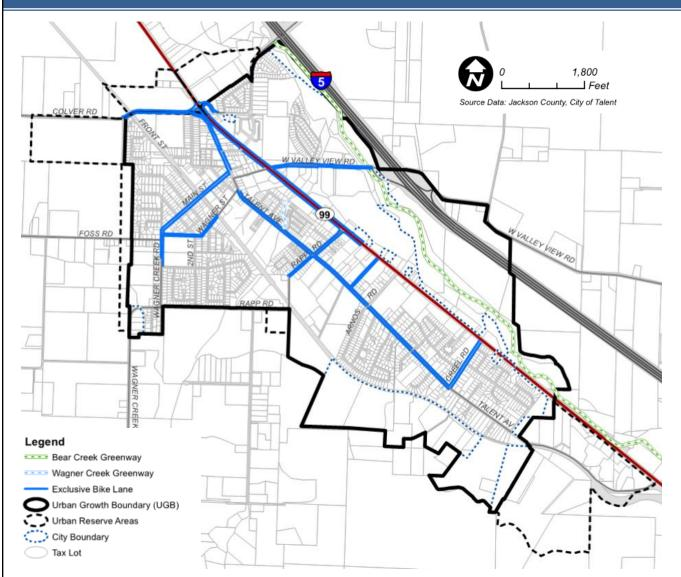
S-5: Option B

- Creates though street serving entire URA
 Creates connection to OR 99
- -Connection to OR 99 shown 900 feet from traffic signal
- -Could widen OR 99 to add a center left-turn lane with no conflict with fire station
- -Reduced speed on OR 99 desirable with development (40 or 45 mph)
- -Could align opposite Option B for TA-4 to create a single intersection
- Could be modified to align opposite Option A for TA-4 to create a single intersection
- Creates connection to Suncrest Rd
- Alignment shown is midway between the two Willow Springs Dr intersections which is consistent with proposed connection in the 2007 TSP





Existing Bicycle System Inventory



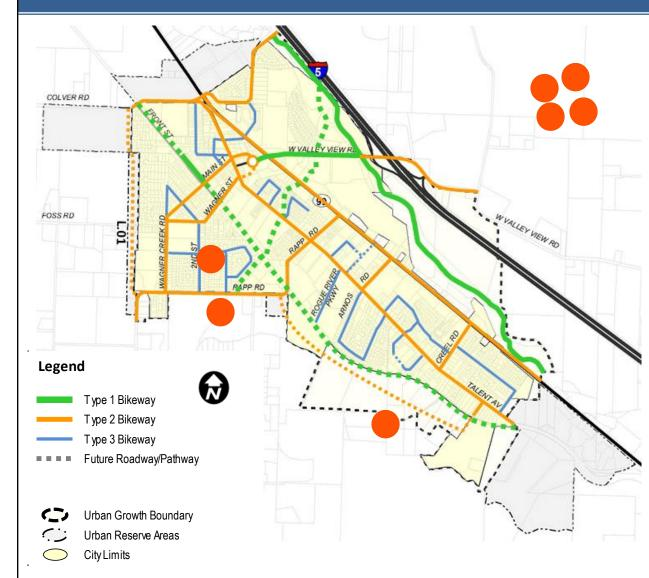
- Actively adding bike lanes since the 2007 TSP
 - On-street bicycle facilities are present in many centrallylocated areas
 - Continuing to create a more cohesive bicycle network in Talent

Major Streets without TWO-WAY bicycle facilities

Street Name	From
OR 99	Rapp – UGB
W Valley View Rd	Talent Ave – OR 99
W Valley View Rd	East City Limits - UGB
2nd St	Wagner - Rapp
Belmont Rd	Talent – End
Colver Rd	Front – UGB
Front St	Wagner – Colver
Rapp Rd	Graham – Wagner Creek
Rogue River Pkwy	North & South of Talent
Suncrest Rd	OR 99 – City Limits
Talent Ave	Lapree – Eva
Talent Ave	Creel – UGB
Wagner Creek Rd	Christian – UGB
Wagner St	Talent - Front

New Bikeway Priority Network





Concept BP-1: A bikeway priority network is a system of interconnected bicycle routes that would enable people to satisfy their daily travel needs within the city or surrounding region by bicycle It would provide connections to key local destinations, including schools, parks, the library, downtown Talent, and other identified activity centers

Type 1 Bikeways: These regional facilities would form the spine of the network, consisting of **highquality, high-priority routes** that provide direct, relatively unimpeded access between local and regional area destinations

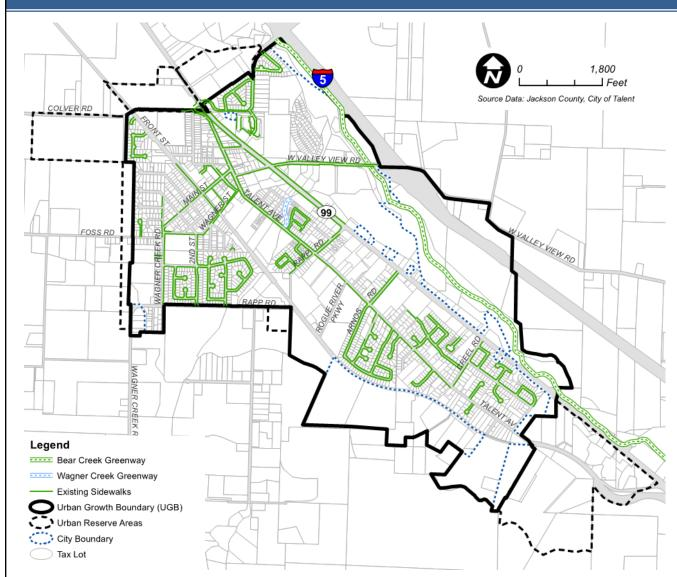
Type 2 Bikeways: These local routes would facilitate **circulation** within Talent using bike lanes with a minimum width of 5 feet and ideally up to 7 feet Type 2 facilities would provide relatively **quick access** between residential neighborhoods and local destinations such as downtown Talent, schools, transit stops and parks

Type 3 Bikeways: These neighborhood routes would be located mostly on **calm residential streets** with **low traffic volumes and speeds** They are designed to provide safe, comfortable, lowstress access to short-distance destinations within neighborhoods and are designed for individuals of all bicycling confidence levels and families of all ages





Existing Pedestrian System Inventory



• Pedestrian system varies around city

- Most newer subdivisions have complete sidewalk systems
- Older neighborhoods often lack adequate facilities
- Actively building sidewalks since the 2007 TSP
 - New sidewalks as part of arterial/collector street projects
 - Sidewalks added along street segments where none existed
 - Second sidewalk constructed where only one side previously

Major Streets without ANY sidewalks

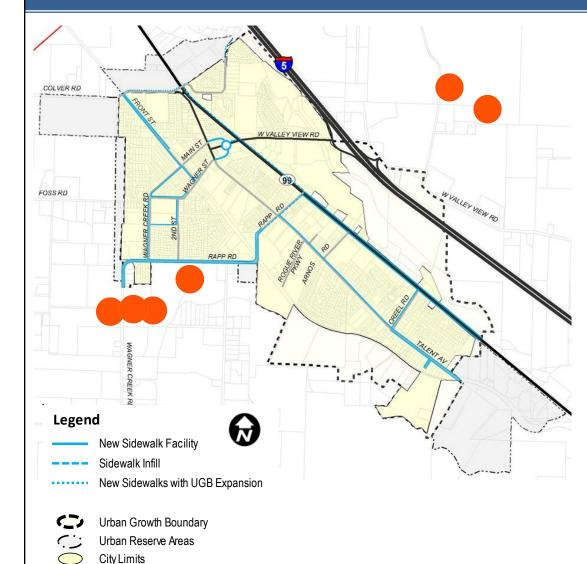
Street	From
OR 99	Rapp – UGB
Belmont Rd	Talent – End
Colver Rd	Front – UGB
Front St	North of Main – Colver
Main St	Front - Wagner Creek
Rapp Rd	Graham - Wagner Creek
Rogue River	North & South of Talent
Talent Ave	Creel Rd - UGB





Sidewalk Network Improvements





- **OR 99** Improve East Sidewalk (Suncrest Rd to Rapp Rd) in locations where newer developments have not installed sidewalks to code
- OR 99 Construct Both Sidewalks (Rapp Rd to south UGB)
- West Valley View Rd Construct North Sidewalk (Main/Wagner St roundabout to OR 99)
- Creel Rd Construct North Sidewalk (Talent Ave to OR 99)
- Talent Ave Construct East Sidewalk (Rapp Rd to Creel Rd)
- Talent Ave Construct Both Sidewalks (Creel Rd to south UGB)
- Rapp Rd Construct South Sidewalk (Graham Way to OR 99) in locations where newer developments have not installed sidewalks to code
- Wagner Creek Rd/Rapp Rd Construct Both Sidewalks (West UGB to Graham Way)
- Wagner Creek Rd Construct West Sidewalk (Rapp Rd to West St/Main St)
- Wagner St Construct North Sidewalk (Wagner Creek Rd to 1st St)
- Wagner St Construct South Sidewalk (CORP RR to John St)
- Front St Construct/Improve East Sidewalk/Path and West Sidewalk (Colver Rd to Wagner St)
- Main St Construct South Sidewalk (Wagner St/West S to Front St)
- Colver Rd Construct North Sidewalk (West UGB to OR 99)
- Suncrest Rd Construct North Sidewalk (Autumn Ridge Rd [east] to East UGB)





Talent Avenue Downtown Bike Connectivity

arking



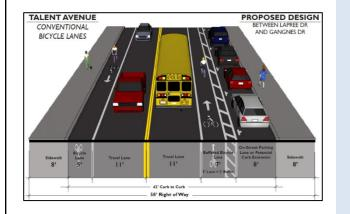
Existing Conditions

Talent Avenue is the main commercial corridor in Talent and has standard bike lanes in both directions with one notable gap in downtown between Lapree Street and a point south of Wagner Street due to a lack of necessary space. This section has two through lanes and two lanes of on-street parking.

Option A

Modifications to

This option would modify the existing onstreet parking to provide enough spaces to stripe two bicycle lanes through this gap. The parking spaces on the west side of the street would be eliminated. The northbound bicycle lane would have a buffer to minimize dooring hazards.





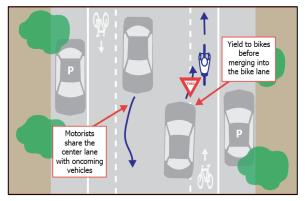
This option would eliminate the double yellow centerline and install sharrow pavement markings and signage along this section, establishing a shared-use environment. Other traffic calming enhancements could also be installed to reduce speeds as necessary. All on-street parking spaces would be retained.



Source: Broome County, NY

Option C Advisory Bike Lanes

This option would install dashed advisory bicycle lanes, which are different from standard bike lanes in that motorists are allowed to drive in them after yielding to bicycle riders. Motorists must share the center lane between the dashed lines with oncoming vehicles. All on-street parking spaces would be retained.



Source: City of Minneapolis





Bear Creek Greenway Realignment at Suncrest Road



Existing Conditions

There is a gap in the Bear Creek Greenway trail at Suncrest Road just north of Talent city limits. The south leg intersection is 375 feet east of the north leg intersection, and trail users are required to use Suncrest Road on a narrow bridge across Bear Creek with two travel lanes and no bike lanes or sidewalks.

Option A – Suncrest Road Traffic Calming Improvements

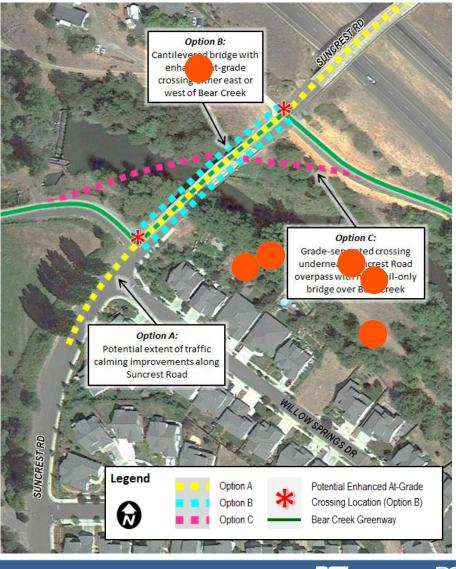
Option A would install warning signage, pavements markings such as sharrows, and possibly user-activated traffic safety warning devices to alert motorists to the presence of trail traffic. Due to the location outside of the city UGB and the speed transition, traffic calming devices such as speed tables are not appropriate.

Option B – Lane Striping Modifications

Option B would construct a new 10-12 foot wide multi-use path on the south side of the existing bridge across Bear Creek. It would include a new consolidated bicycle/pedestrian crossing where the existing trail connects on the north side of Suncrest Road, with traffic safety warning devices such as a rectangular rapid flash beacon (RRFB) to alert motorists when trail users are crossing.

Option C – Grade-Separated Crossing

Option C realigns the Bear Creek Greenway under the existing Suncrest Road overcrossing at Bear Creek combined with a new trail-only Bear Creek crossing north of Suncrest Road. With this grade separation, the greenway would be completely segregated from roadway traffic.





Other Multimodal Improvements



The following projects would address deficiencies in the current bicycle network. Some projects may require minor right of way acquisition or easements.

Bear Creek Greenway Upgrade to Statewide Multi-use Path Standards

This project would widen the Bear Creek Greenway trail to statewide multi-use path standards where it is currently substandard north of the Bear Creek bridge. Currently, the trail is constrained due to the adjacent creek and encroaching development. Additional right of way would be needed from adjacent property for implementation.

West Valley View Road Bicycle Facilities over I-5 and East to UGB

Bicycle facilities need to continue from the urberea into the rural areas. The TSP has identified this deficiency with recommendation for shoulder widening. The projects in IAMP 21 more fully investigates options for improvements.



Greenway approaching West Valley View Road



Crossing bridge over I-5

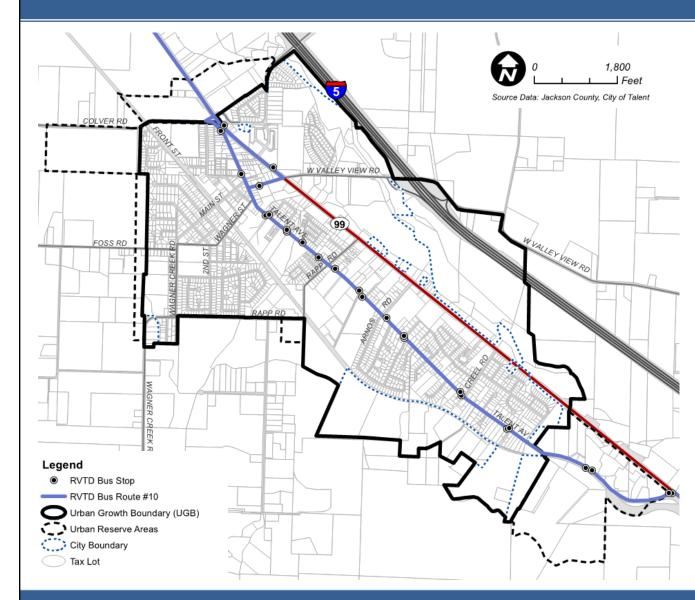


Nearing northbound ramps



Transit System





Rogue Valley Transportation District (RVTD) Route 10

- Service is provided Monday through Friday
- Limited Saturday service

Route 10 Bus Stop Amenities		
Shelter	6 stops	
Sidewalks	13 stops	
Lighting	8 stops	
Schedule Information	0 stops	
Seating	5 stops	
Loading Pad	13 stops	
Bike Parking	24 stops	

Other transit services include:

- Valley Lift Service for those unable to use a regular lift equipped bus
- TransLink Non-emergency medical transportation
- Taxi Service
- Intercity Bus Service Greyhound stop is located at OR 99/South Valley View Road



Talent TSP Update – Open House #2

New Transit Projects



Route 10 Service Adjustments

Route 10 currently experiences on-time performance issues. The route and route cycle is long, making schedule adherence sometimes difficult. RVTD is reviewing options to improve on-time performance, including combining stops and splitting the route into two routes.

City Circulator

A city-wide circulator service could connect riders to routed bus service and provide access to community destinations within Talent. The circulator could serve residential areas to the west of Talent Ave.

High Capacity Transit (HCT)

The existing Route 10 service is unlikely to attract many "choice"

riders (that is, those riders who could otherwise drive or get to their destination). RVTD's Ten-Year Plan includes discussion of bus rapid transit (BRT) and potential light rail between Medford and Ashland. BRT service along OR 99 between Medford and Ashland most likely HCT improvement in Talent.

Feeder Service

Feeder service could connect riders who live too far from an existing stop to routed service. RVTD is considering a "Valley Feeder" service that would make use of unused capacity in the paratransit system. Riders within a ¾ mile of a RVTD line could call and reserve a ride on an available vehicle to their nearest bus stop or final destination.

Transportation Demand Management (TDM) strategies

Talent does not currently have park and ride facilities. The demand for parkand-ride lots is difficult to forecast, given that potential park-and-ride users are likely to be "choice". The City could consider working with private property owners to establish park and ride stalls in areas where parking is underutilized. The TSP contains policies that support workplace TDM programs in the community.

City of Talent Public Transportation Service

The City acquired a van from RVTD in 2013. The City does not currently have plans for its use, but the van could be used to provide public transportation to Talent residents. The van could be used to enhance public transportation in many possible ways:

- The van could provide supplemental service to disadvantaged populations identified in RVTD's Coordinated Human Services Transportation Plan. For instance, the van could provide trips to elderly or disabled citizens within Talent to supplement RVTD's paratransit service.
- The van could be employed within the City as routed circulator or feeder service, potentially utilizing existing RVTD stops on Talent Avenue in addition to other stops on a defined route.

Bus Stop Amenities

None of the bus stops in Talent have printed schedule information available. Many transit riders reported schedule information to plan their trips. Schedule information could be provided at all stops in Talent at low cost. Improving sidewalks adjacent to and at the stops themselves would also improve pedestrian safety and increase comfort for riders waiting at bus stops.



